# EFFECT OF SEA SURFACE TEMPERATURE ON THE DISTRIBUTION OF COMMON MINKE WHALES OFF SOUTHEASTERN HOKKAIDO, JAPAN, BETWEEN 2002 AND 2006, WITH NOTES ON THE FORMATION OF PACIFIC SAURY FISHING GROUNDS

# Hiroto MURASE1\*, Koji MATSUOKA2 and Kazuyoshi WATANABE3

 <sup>1</sup>Laboratory of Cetacean Biology, Tokyo University of Marine Science and Technology, 4–7–1 Konan, Minato-ku, Tokyo 108–8477, Japan
<sup>2</sup>Institute of Cetacean Research, 4–5 Toyomi-cho, Chuo-ku, Tokyo 104–0055, Japan
<sup>3</sup>Japan Fisheries Information Center, 4–5 Toyomi-cho, Chuo-ku, Tokyo 104–0055, Japan
\*Corresponding author: hmuras0@kaiyodai.ac.jp

#### Abstract

The relationships between oceanographic conditions and the distribution of common minke whales off southeastern Hokkaido was investigated in this study. Sighting surveys of common minke whales in this region were conducted in September, in 2002 and from 2004 to 2006. The density index (DI, the number of schools per 100 n.miles) of the whales decreased from 5.6 schools in 2002 to 1.2 schools in 2006. During the 4 years in which surveys were conducted, the monthly mean sea surface temperature (SST) in the survey area increased from 16.6°C in 2002 to 19.5°C in 2006, while the mean SST recorded at sighting locations was 15.5°C. The proportions of surveyed areas with a monthly mean SST  $\leq 16^{\circ}$ C in 2002 and 2004 were 46.5% and 17.0% respectively, whereas in 2005 and 2006, none of these areas had a monthly mean SST of less than 16°C. Pacific saury are among the major prey items of the minke whales in this region, and the number of the fishing boats was used as an indicator of the presence of the species in the surveyed area. The 4 year mean SST at the locations of the boats was 15.1°C. A reduction in the local abundance of the saury from 2002 to 2006 was inferred from the number of the boats operating in the region. These findings suggested that the apparent decline in the abundance of whales in the study area was associated with changes in SST and the availability of Pacific saury.

Key words: *Balaenoptera acutorostrata*, *Cololabis saira*, habitat, North Pacific, Oyashio, spatial distribution.

## Introduction

The common minke whale (*Balaenoptera acutorostrata*, hereafter minke whale) is a small species of baleen whale with body length of approximately 8 m at physical maturity (Kato, 1992), and has been reported to live to ages of up to 49 years (Maeda *et al.*, 2017). Records of past commercial catches indicate that the waters off southeastern Hokkaido (also known as the Doto region), Japan, are among the most important summer feeding areas for the Okhotsk Sea–West Pacific Stock (O Stock) of the species, particularly for immature individuals and mature males (Hatanaka and Miyashita, 1997; Kasamatsu and Tanaka, 1992). The results of the Japanese Whale Research Program under Special Permit in the western North Pacific (JARPN) and its Phase II (JARPN II) between 1994 and 2016

showed that they fed on a variety of prey species, such as krill, Japanese common squid (*Todarodes pacificus*), Japanese anchovy (*Engraulis japonicus*), Pacific saury (*Cololabis saira*, hereafter saury) and walleye pollock (*Gadus chalcogrammus*) in the western North Pacific (Konishi *et al.*, 2009; Murase *et al.*, 2007; Tamura *et al.*, 2009). It has been suggested that the spatial distribution of minke whales off southwestern Hokkaido during September could be associated with the distribution of saury (Tamura and Fujise, 2002). Nevertheless, despite this conjecture, it has yet to be sufficiently established whether changes in the minke whale spatial distribution are associated with the distribution of saury and/or oceanographic conditions (e.g., sea surface temperature, SST).

The saury, along with other small pelagic fishes, such as Japanese sardine (*Sardinops melanost-ictus*), Japanese anchovy, and chub mackerel (*Scomber japonicus*), is regarded as an economically important species in Japan (Watari *et al.*, 2019). Since the 1900s, the commercial catches and biomass of these small pelagic fish have fluctuated, reflecting decadal changes in species composition (i.e., species replacement) (Yatsu, 2019). Fluctuations in the populations of small pelagic fish detected during the 20th century have been linked to cold and warm water temperature regimes, as indicated by the Pacific Decadal Oscillation (PDO) index. However, the regime around Japan from the 2000s to 2010s was now defined as an unconventional regime as the relationship did not follow previous ones (Kuroda *et al.*, 2020). It should be noted that the biomass of saury was high in the 2000s in the time series between 1980 and 2018 (4th Meeting of the Technical Working Group on Pacific Saury Stock Assessment, 2019).

Saury generally (1) spawn during the winter months in the Kuroshio (the subtropical western boundary current with warm high-salinity water) waters off the southern coastline of Japan, (2) migrate to the North Pacific subarctic-subtropical transition zone during summer to feed and (3) commence their southbound return migration to the spawning grounds (Fuji et al., 2020; Fukushima, 1979; Kosaka, 2000; Watanabe and Lo, 1989). It is in September during this southbound migration that the saury is commercially fished in grounds off the southeastern coast of Hokkaido. With the transition of the seasons from summer to autumn, the first branch of the Oyashio (the subarctic western boundary current with cold low-salinity water) extends southward along the coast of Hokkaido and Honshu, showing annual variation in both pattern and extent. The location of these saury fishing grounds off Hokkaido is determined by the location of the Oyashio front (the 5°C water temperature isotherm at a depth of 100 m), and accordingly shifts from year to year, tracking the variable pattern of the Oyashio front (Yasuda and Kitagawa, 1996). The primary indicator determining the location of the saury fishing grounds is SST, and it has been reported that the mode of SST at the fishing grounds in this area is 15°C (Tseng et al., 2011; Watanabe et al., 2006). It can thus be speculated that the spatial distribution of minke whales off southeastern Hokkaido in September is associated with the seasonal extent of the Oyashio current and/or the southbound saury migration.

The findings of previous studies have provided evidence indicating that the spatial distribution of minke whales worldwide is associated with a diverse range of biotic and abiotic factors, including bottom depth, topography, seafloor substrate, oceanographic conditions (e.g., SST); and the distribution of prey species (Chavez-Rosales *et al.*, 2019; Doniol-Valcroze *et al.*, 2007; Hamazaki, 2002; Hooker *et al.*, 1999; Ingram *et al.*, 2007; Macleod *et al.*, 2004; Naud *et al.*, 2003; Skern-Mauritzen *et al.*, 2011; Tetley *et al.*, 2008; Waggitt *et al.*, 2020; Zerbini *et al.*, 2016). However, given that these associations tend to differ depending on location and season, it has hitherto not been possible to draw any general conclusions. Consequently, to gain a better understanding of minke whale ecology, the location and season-specific effects of biotic and abiotic factors on the spatial distribution of these whales warrant further investigation.

In this study, it was sought to determine the associations among oceanographic conditions, and the distribution of saury and minke whales off southeastern Hokkaido in September. Specifically, the aims were to investigate (1) whether the distribution of minke whales in this area in September is related to SST, and (2) whether the spatial distribution of minke whales is related to the presence of saury. An

earlier version of this paper was submitted to the International Whaling Commission's Scientific Committee as Appendix 4 of paper SC/59/O7 in 2006.

## **Materials and Methods**

Sighting surveys of minke whales were conducted off the coast of southeastern Hokkaido, Japan, in 2002, 2004, 2005, and 2006, as a part of the coastal component of JARPN II (Hakamada *et al.*, 2009). The longitudinal boundaries of the survey area were set at 143°15′E and 146°00′E, whereas the latitudinal boundaries were set at the 50 m isobath and 41°N (Fig. 1). Surveys were conducted during the month of September in the aforementioned years (Fig. 2). The survey area between 143°15′E and 146°00′E was stratified into the following four strata: an Offshore (O) stratum and three coastal strata [coastal-Center (C), coastal-East (E), and coastal-West (W)], with the boundary between the offshore and coastal strata being set at a distance of 60 n.miles from the Hokkaido coastline. In 2005 and 2006, an additional stratum (H) was surveyed off Hidaka sub-prefecture (between 142°30′E and 143°15′E).

Sighting surveys were conducted from onboard the survey vessel (SV) *Kyoshin-Maru No. 2* (372 GT; Kyodo Senpaku Co., Ltd). Primary observers were allocated to the top barrel (3 observers) and the upper bridge (2 observers). Zigzag tracklines with randomly selected starting points were constructed in the survey area. The sighting survey (i.e., on-effort) was conducted during daylight hours from 1 hour after sunrise to 1 hour before sunset under acceptable weather conditions (i.e., the visibility was 2.0 nautical miles or more, the wind speed was 20 knots or less, and the Beaufort wind force scale was less than 6), and the nominal steaming speed along the tracklines was 10 knots. Sightings during the on-effort were treated as primary sightings.

There were two survey modes: Closing Mode and Passing Mode. Closing Mode was applied in 2002 and 2004 while Passing Mode was applied in 2005 and 2006 to increase survey coverages. When the sightings during Closing Mode (primary sightings) were likely to be minke whales, the SV approached them to confirm species and individuals within the schools. Sightings during the approaches to primary sightings were secondary sightings and were not included in the analysis. During Passing Mode, no approach was made to sightings. All sightings made in the Passing Mode were treated as

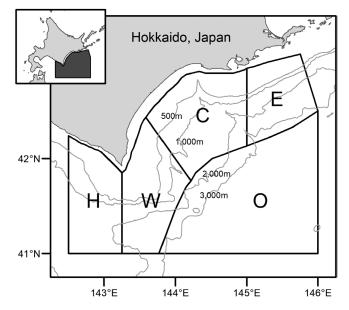
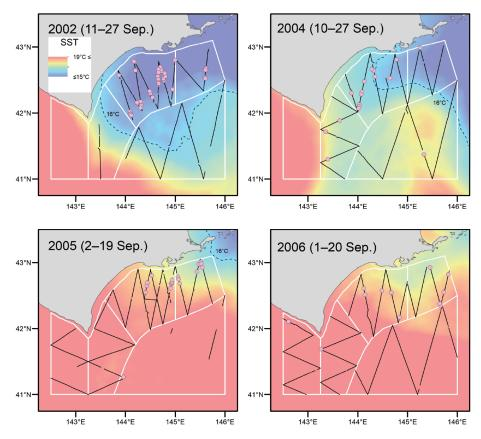


Fig. 1. Surveyed strata off the coast of southeastern Hokkaido, Japan [coastal-Center (C), coastal-East (E), coastal-West (W), Offshore (O)] and off Hidaka sub-prefecture (H). Black lines represent the boundaries between strata, and thin gray lines indicate isobaths.



**Fig. 2.** Surveyed tracklines (black lines) and positions of common minke whale sightings (pink circles) off the coast of southeastern Hokkaido, Japan, in September 2002, 2004, 2005, and 2006. The monthly mean sea surface temperatures (SSTs) derived from GHRSST are also shown. Dashed black lines represent the 16°C isotherms, and white lines indicate the boundaries between strata.

primary sightings. However, if the identity of the species sighted was uncertain, abeam closing was conducted during Passing Mode. Given that the minke whales observed during the survey tended to occur individually rather than in schools, application of the Passing Mode is deemed adequate.

Density indices of schools and individuals (DI, the number of schools and individuals sighted per 100 n.miles) were calculated for each stratum in each survey year to show relative abundance of minke whales. Mean values of the SSTs recorded at the time of each sighting were obtained for each stratum in each of the survey years. Estimated abundance of minke whales based on the line transect sampling (Hakamada *et al.*, 2009) and amount of saury consumed by the whales (Tamura *et al.*, 2009) at the time of surveys were also used in this study.

As an indicator of the presence of saury, numbers of commercial saury fishing boats were summarized by each stratum in each survey year. Mean of SST recorded by the fishing boats was also summarized by each stratum in each survey year. The data of fishing positions of the boats and SST were provided by the Japan Fisheries Information Service Center (JAFIC).

SST data, A Group for High Resolution Sea Surface Temperature (GHRSST) Level 4 sea surface temperature analysis (JPL MUR MEaSUREs Project, 2010), were used to characterize oceanographic conditions at the time of the surveys. Monthly mean September SST data corresponding to the survey periods with a global 0.01 degrees grid spatial resolution were extracted using Marine Geospatial Ecology Tools 0.8a73 (Roberts *et al.*, 2010). Data pertaining to sightings, fishing boat locations, and SST were overlaid on maps using a geographic information system (GIS), ArcGIS Desktop 10.7 (ESRI, US). The area of sea surface classified by 1°C SST increments was also calculated using the GIS. ETOPO1 global relief model (Amante and Eakins, 2009) and A Global Self-consistent, Hierarchical, High-resolution Geography Database (GSHHG) (Wessel and Smith, 1996) data were also used

in the maps. The UTM zone 55N projection was used for the mapping.

# Results

## All strata

The surveyed tracklines and the sighting positions of minke whales were overlaid on the SST maps (Fig. 2), as were the positions of the saury fishing boats (Fig. 3). These maps indicated an increase in the overall SST in the survey area during the course of the survey period from 2002 to 2006. Mean SST was found to have risen from 16.6°C in 2002 to 19.5°C in 2006 (Table 1). The frequency of the number of minke whale sightings with respect to SST (1°C increments) is shown in Fig. 4. During the four survey years, the mean SST at sightings positions was  $15.5^{\circ}C$  (CV=12.4%, n=87), whereas that in the years 2002, 2004, 2005, and 2006 was 14.3°C (CV=8.0%, n=38), 15.4°C (CV=4.5%, n=17), 15.6°C (CV=8.4%, n=20), 19.1°C (CV=6.0%, n=12), respectively (Table 1). Correspondingly reductions in the DIs, abundance, and saury consumption of minke whales were detected from 2002 to 2006. The frequency of the number of saury fishing boats with respect to SST (1°C increments) is shown in Fig. 5. Mean SST at the fishing positions of saury fishing boats over the four survey years was 15.1°C (CV=10.2%, n=2,646), whereas that in 2006 was 16.4°C (CV=10.3%, n=450) (Table 1). Notably, there were fewer boats fishing for saury in 2006. The frequency of area (n.mile<sup>2</sup>) of SST  $\leq 16^{\circ}$ C and  $> 16^{\circ}$ C in all survey strata in September 2002, 2004, 2005, and 2006 is summarized in Table 1. Given that over the four survey years, the mean SST at the sighing positions of minke whales was 15.5°C, a temperature of 16°C was set as a cutoff point. From 2002 to 2006, a contraction

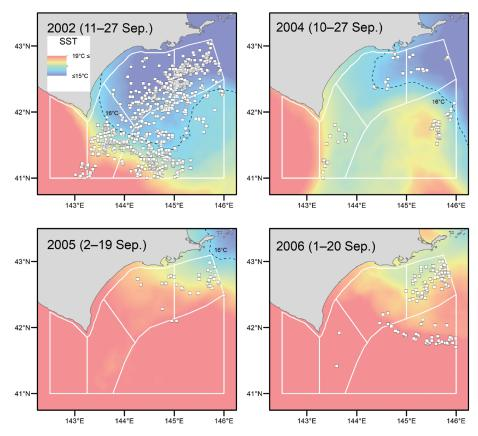


Fig. 3. The fishing positions of commercial Pacific saury fishing boats (open squares) off the coast of southeastern Hokkaido, Japan, in September 2002, 2004, 2005, and 2006. The monthly mean sea surface temperatures (SSTs) derived from GHRSST are also shown. Dashed black lines represent the 16°C isotherms, and white lines indicate the boundaries between strata.

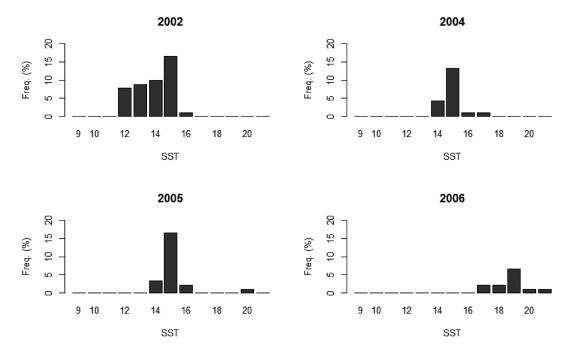
**Table 1.** Summary of the September sightings and Pacific saury consumption of common minke whales, sea surface temperatures (SST) derived from GHRSST, and commercial Pacific saury fishing boats in the survey area. The density index (DI) indicates the number of schools/individuals per 100 n.miles. Values for the abundance and Pacific saury consumption of minke whales were obtained from Hakamada *et al.* (2009) and Tamura *et al.* (2009). Note that data for Pacific saury consumption are only available for "All strata".

Year	Common minke whale sightings & saury consumption									SST in survey blocks (GHRSST)				Commercial Pacific saury boats	
	Effort (n.miles)	Sch.	Ind.	Mean SST (°C)	DI (Sch.)	DI (Ind.)	Abundance		Saury	Mean		Area ≤16°C	Area 16°C<	Number	Mean SST
							Ind.	CV	consumption (mt)		CV	(%)	(%)	of boats	(°C)
All stra	ta														
2002	681.5	38	40	14.3	5.6	5.9	601	0.4	861	16.6	9.8	46.5	53.5	1,815	14.8
2004	809.4	17	18	15.4	2.1	2.2	368	0.4	1,075	17.1	6.6	17.0	83.0	256	14.9
2005	827.1	20	21	15.6	2.4	2.5	316	0.4	39	19.1	4.6	0.0	100.0	125	15.5
2006	994.0	12	12	19.1	1.2	1.2	241	0.4	153	19.5	5.8	0.0	100.0	450	16.4
C strat	um														
2002	272.6	33	34	14.4	12.1	12.5	323	0.2		15.1	2.3	100.0	0.0	403	14.6
2004	238.7	12	13	15.5	5.0	5.4	175	0.4		16.2	2.6	30.2	69.8	36	15.0
2005	365.3	10	11	15.4	2.7	3.0	81	0.7		18.5	2.0	0.0	100.0	47	15.0
2006	247.4	5	5	18.7	2.0	2.0	75	0.4	_	18.6	4.1	0.0	100.0	25	15.7
E strat	um														
2002	73.5	5	6	13.8	6.8	8.2	117	1.1		15.0	3.4	100.0	0.0	431	14.2
2004	140.6	1	1	15.1	0.7	0.7	16	1.1		15.4	3.9	83.9	16.1	56	15.0
2005	127.7	9	9	15.3	7.0	7.0	135	0.3		17.8	4.3	0.0	100.0	81	15.5
2006	145.0	5	5	18.9	3.4	3.4	65	0.7		17.8	2.7	0.0	100.0	324	16.5
W strat	um														
2002	48.2	0	0		0.0	0.0	0	0.0		17.1	7.1	28.2	71.8	305	15.2
2004	164.9	3	3	14.9	1.8	1.8	52	0.4		17.1	2.2	0.0	100.0	59	15.6
2005	180.3	1	1	20.7	0.6	0.6	15	1.1		19.1	1.5	0.0	100.0	0	_
2006	161.9	1	1	20.0	0.6	0.6	19	0.9		19.7	1.5	0.0	100.0	4	16.7
0 strat	um														
2002	287.2	0	0		0.0	0.0	0	0.0		16.5	4.7	29.2	70.8	664	15.0
2004	265.2	1	1	17.4	0.4	0.4	27	1.0		17.2	3.1	3.9	96.1	105	14.5
2005	41.7	0	0		0.0	0.0	0	0.0		19.3	1.1	0.0	100.0	7	18.1
2006	285.3	0	0		0.0	0.0	0	0.0		20.1	4.4	0.0	100.0	98	16.2
H strat	um														
2002										19.6	3.2	0.0	100.0	17	16.9
2004			_				_			19.1	2.1	0.0	100.0	0	
2005	112.1	0	0		0.0	0.0	0	0.0		20.7	2.1	0.0	100.0	0	
2006	154.4	1	1	21.3	0.6	0.6	18	1.0	_	20.4	2.0	0.0	100.0	0	_

in the size of the area with an SST  $\leq 16^{\circ}$ C was recorded, with none of the areas having an SST of less 16°C in 2005 and 2006.

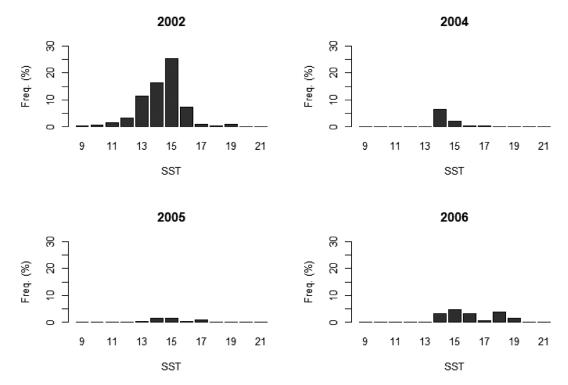
#### Coastal-Center (C) stratum

Overall patterns of SST distribution, sightings of minke whales, and the positions of saury fishing boats in the C stratum were similar to those characterizing the entire survey area (Table 1). Most of sightings during surveys were found in this stratum. Over the four survey years, the mean SST recorded at the positions of minke whale sightings in this stratum was  $15.1^{\circ}C$  (CV=10.1%, n=60), whereas in 2006 it was  $18.7^{\circ}C$  (CV=3.9%, n=5). Comparatively, the mean SST at the fishing positions of commercial saury boats during these 4 years was  $14.7^{\circ}C$  (CV=7.4%, n=511), and that in 2006 was  $15.7^{\circ}C$  (CV=0.8%, n=25). The location of the  $16.0^{\circ}C$  isotherm SST front indicated that SST in the entire stratum was lower than  $16.0^{\circ}C$  in 2002, whereas in 2004, the temperature in only a small portion of the eastern part of the stratum was lower than this value (Fig. 2). Contrastingly, in 2005 and



DISTRIBUTION OF MINKE WHALE OFF HOKKAIDO

**Fig. 4.** Frequency of the number of common minke whale sightings according to sea surface temperature (SST: 1°C increments) in all surveyed strata off the coast of southeastern Hokkaido, Japan, in September 2002, 2004, 2005, and 2006. Data from all the years are pooled to calculate the frequency. SSTs recorded at sighting positions were used.



**Fig. 5.** Frequency of the number of commercial Pacific saury boats according to sea surface temperature (SST: 1°C increments) in all surveyed strata off the coast of southeastern Hokkaido, Japan, in September 2002, 2004, 2005, and 2006. Data from all the years are pooled to calculate the frequency. SSTs recorded at the positions of boats were used.

2006, no evidence of a 16.0°C isotherm SST front in this stratum was detected. Corresponding to an increase in the mean SST of this stratum from 2002 to 2006, a reduction in DI values was detected, and similarly a reduction in the frequency of SST  $\leq 16$ °C during this period was recorded (Table 1).

# Strata other than the C stratum

Compared with the C stratum, fewer sightings were made in the O and H strata, where mean SSTs were high regardless of the year of survey (Table 1). In the W stratum, the DIs and abundance were highest in 2004, coinciding with a period during which an area of relatively low SST extended over the stratum (Fig. 2), giving rise to the lowest (Table 1) and spatially homogeneous (Fig. 2) SST. Contrastingly, in the E stratum, DIs and abundance were the lowest in 2004. With respect to other survey years, the W stratum was found to be characterized by homogeneously high SSTs in 2005 and 2006 and a marked 16.0°C isotherm SST front in 2002, whereas in 2005 and 2006, DIs and abundance in the E stratum were higher than those in the C stratum.

#### Discussion

The mean SST (15.1°C) recorded at the positions of minke whale sightings in the C stratum lies within the range of 7 to 17°C that has previously been reported for sightings of this species in the western North Pacific (Matsuoka *et al.*, 2000). Notably, relatively few minke whales were sighted in the C stratum when the SST was higher than 16.0°C, and thus it is conceivable that the distribution of minke whales is limited to within the SST range reported by Matsuoka *et al.* (2000). Consistent with findings in the present study, Watanabe *et al.* (2006) have reported that mode SST at the saury fishing boat positions was 15.0°C. Consequently, it would appear that minke and saury have a similar suitable range of SSTs. In this regard, it has been reported that the timing and route of the saury migration from northern waters to those off the southeastern coast of Hokkaido show considerable changes coinciding with annual fluctuation in oceanographic conditions (Fukushima, 1979; Yasuda and Kitagawa, 1996; Yasuda and Watanabe, 1994).

Historical commercial catch data indicate that the migration and spatial distribution of minke whales in the western North Pacific differ with respect to sex and maturation stage (Hatanaka and Miyashita, 1997; Ohsumi, 1983; Omura and Sakiura, 1956; Wada, 1989). The findings of JARPN II in the C stratum have revealed that immature individuals are generally distributed in coastal waters whereas mature males tend to be found at both coastal and offshore waters (Kishiro *et al.*, 2009). In this regard, it has been suggested that mature minke whale males showed prey preference for saury over other species, such as krill and walleye pollock (Kishiro *et al.*, 2009). The number of mature males in the C stratum during the period of the JARPN II survey declined from 2002 to 2006 (Kishiro *et al.*, 2009), coinciding with the decline of DIs and abundance reported in this study.

At least two different stocks of minke whales have been identified in the waters around Japan, namely the J and O stocks (Goto and Pastene, 1997; Kato, 1992; Ohsumi, 1977; Omura and Sakiura, 1956; Pastene *et al.*, 2007; Wada and Numachi, 1991). Of these, O stock is mainly distributed in the waters of the western North Pacific, whereas J stock is mainly distributed in the Sea of Japan, al-though it has been reported that a small proportion of this stock mixed with O stock off the southeastern coast of Hokkaido (Pastene *et al.*, 2016). Although the exact route whereby mature O stock males migrate is still under investigation, it is evident that during the summer months, at least a proportion of these individuals migrates northward in offshore regions of the western North Pacific (e.g., east of 150°E) (Zenitani *et al.*, 2000). Moreover, it seems probable that during autumn, they migrate southward along the coastal region of Japan, including waters off the southeastern coast of Hokkaido in autumn. The migration timing and route of mature male minke whales would thus appear to be similar to that of the saury, and indeed, these whales are known to feed on saury in both offshore regions and the

waters off southeastern coast of Hokkaido (Lindstrøm et al., 1998; Tamura et al., 1998).

Findings in the present study provide evidence in support of the hypothesis that the migration route of mature male minke whales coincides with a suitable SST (approximately 15°C) and the migration of their primary prey species, the saury. In the C stratum, these mature males could make a high contribution to the observed changes in DIs and abundance. For example, in response to a suitable SST and an abundance of saury (as in 2002), many mature males could migrate into the stratum, whereas in contrast, when SSTs exceed a suitable level, and the availability of saury is low (as in 2006), there would be relatively few migrants in this stratum.

Collectively, the findings of this study indicate that the abundance of minke whales in a particular area is influenced to varying extents by changes in oceanographic conditions and the availability of prey. In this regard, abrupt changes in the abundance of minke whales have been reported in other regions of the world. For example, changes in abundance of this species in Icelandic waters have been linked to changes in oceanographic conditions and the patterns of prey species distribution (Víkingsson *et al.*, 2015). Consequently, to gain a reasonably clear understanding of the factors underlying such changes, analyses of whale sighting data should simultaneously take into consideration data obtained for a range of environmental variables, thereby enabling us to distinguish between apparent and absolute changes in abundance.

A stock assessment for a time series between 1980 and 2018, revealed that the overall abundance of saury was generally high during the period covered by the present study (2002–2006) (4th Meeting of the Technical Working Group on Pacific Saury Stock Assessment, 2019). Furthermore, the findings of a population dynamics study appear to indicate no abrupt change in abundance of the O stock of minke whales during the period between the 1990s and 2010s (Kitakado and Maeda, 2016). On the basis of these findings, it can be concluded that observed changes in the abundance of minke whales in waters off the southeastern coast of Hokkaido between 2002 and 2006 were apparent rather than actual changes, attributable to annual variations in oceanographic conditions. These variations similarly influence the route and timing of saury migrations. It seems probable that the apparent change in the abundance of minke whales coincided with changes in local oceanographic conditions and the availability of saury. It was reported that contractions in the size of potential saury fishing grounds off southeastern Hokkaido were associated with increases of SST and sea level anomaly, a reduction in chlorophyll concentration, an increase in the frequency of clockwise eddies, and a reduction in Oyashio transport (Kuroda and Yokouchi, 2017). It should be noted that the abundance index of saury in the present study area in August and September was high in 2002, although low between 2004 and 2006 in response to the environmental conditions (Kuroda and Yokouchi, 2017).

Nevertheless, given that minke whales also consume other prey items, such as Japanese anchovy, walleye pollock, and Japanese common squid (Tamura *et al.*, 2009), the interrelationships among minke whales, their prey, and oceanographic conditions in this region might be more complex than hitherto assumed. In this context, minke whales in the surveyed region have in the past fed on Japanese sardine and mackerel when the abundances of these prey were high (Kasamatsu and Tanaka, 1992). However, it has yet to be ascertained how the minke whale distribution changes in response to the replacement of pelagic fish species, along with changes in oceanographic conditions. Accordingly, long-term monitoring of both the whales and their prey, together with oceanographic conditions, will be necessary to gain a realistic insight into the factors underlying changes in the distribution of minke whales in the waters off southeastern Hokkaido.

#### Acknowledgements

The authors express their thanks to all the members engaged in the coastal component of JARPN II off Kushiro. The Japan Fisheries Information Service Center kindly provided data regarding commercial Pacific saury fisheries boats. This research was supported by the Fisheries Agency of Japan, the Fisheries Research Agency of Japan, and the Institute of Cetacean Research. We thank these institutions for their support. The authors express their sincere thanks to the anonymous reviewers.

#### References

- 4th Meeting of the Technical Working Group on Pacific Saury Stock Assessment. 2019. 4th Meeting Report. NPFC-2019-TWG PSSA04-Final Report. 50 pp. (Available at www.npfc.int).
- Amante, C. and Eakins, B. W. 2009. ETOPO1 1 Arc-Minute Global Relief Model: Procedures, Data Sources and Analysis. NOAA Technical Memorandum NESDIS NGDC-24. 19 pp.
- Chavez-Rosales, S., Palka, D. L., Garrison, L. P. and Josephson, E. A. 2019. Environmental predictors of habitat suitability and occurrence of cetaceans in the western North Atlantic Ocean. *Sci. Rep.* 9: 5833. doi: 10.1038/s41598-019-42288-6.
- Doniol-Valcroze, T., Berteaux, D., Larouche, P. and Sears, R. 2007. Influence of thermal fronts on habitat selection by four rorqual whale species in the Gulf of St. Lawrence. *Mar. Ecol. Prog. Ser.* 335: 207–216. doi: 10.3354/meps335207.
- Fuji, T., Kurita, Y., Suyama, S. and Ambe, D. 2020. Estimating the spawning ground of Pacific saury *Cololabis saira* by using the distribution and geographical variation in maturation status of adult fish during the main spawning season. *Fish. Oceanogr.* 30(4): 382–396. doi: 10.1111/fog.12525.
- Fukushima, S. 1979. Synoptic analysis of migration and fishing conditions of saury in the northwest Pacific Ocean. Bull. Tohoku Reg. Fish. Res. Lab. 41: 1–70 (in Japanese with English abstract).
- Goto, M. and Pastene, L. A. 1997. Population structure of the western North Pacific minke whale based on an RFLP analysis of the mtDNA control region. *Rep. int. Whal. Commn.* 47: 531–537.
- Hakamada, T., Matsuoka, K. and Miyashita, T. 2009. The number of western North Pacific common minke whales (*Balaenoptera acutorostrata*) distributed in JARPN II coastal survey areas. Paper SC/J09/JR8 presented to the IWC Scientific Committee Expert Workshop to review the JARPN II Programme, Yokohama, January 2009 (unpublished). 12 pp. [Paper available from the Office of the IWC].
- Hamazaki, T. 2002. Spatiotemporal prediction models of cetacean habitats in the Mid-Western North Atlantic Ocean (from Cape Hatteras, North Carolina, U.S.A. to Nova Scotia, Canada). *Mar. Mamm. Sci.* 18(4): 920–939. doi: 10.1111/j.1748-7692.2002.tb01082.x.
- Hatanaka, H. and Miyashita, T. 1997. On the feeding migration of the Okhotsk Sea-West Pacific stock of minke whales, estimates based on length composition data. *Rep. int. Whal. Commn.* 47: 557–564.
- Hooker, S. K., Whitehead, H. and Gowans, S. 1999. Marine protected area design and the spatial and temporal distribution of cetaceans in a submarine canyon. *Conserv. Biol.* 13(3): 592–602. doi: 10.1046/j.1523-1739.1999.98099.x.
- Ingram, S. N., Walshe, L., Johnston, D. and Rogan, E. 2007. Habitat partitioning and the influence of benthic topography and oceanography on the distribution of fin and minke whales in the Bay of Fundy, Canada. J. Mar. Biol. Ass. 87(1): 149–156. doi: 10.1017/S0025315407054884.
- JPL MUR MEaSUREs Project. 2010. GHRSST Level 4 MUR Global Foundation Sea Surface Temperature Analysis. Ver. 2. PO.DAAC, CA, USA. Dataset accessed 2020-12-19 at https://doi.org/10.5067/GHGMR-4FJ01.
- Kasamatsu, F. and Tanaka, S. 1992. Annual changes in prey species of minke whales taken off Japan 1948–87. Nippon Suisan Gakkaishi 58: 637–651. doi: 10.2331/suisan.58.637.
- Kato, H. 1992. Body length, reproduction and stock separation of minke whales off northern Japan. *Rep. int. Whal. Commn.* 42: 443–453.
- Kishiro, T., Yoshida, H., Tamura, T., Konishi, K., Kanda, N., Okamoto, R. and Kato, H. 2009. Relationship between body size, maturity, and feeding habit of common minke whales off Kushiro in autumn season, from 2002–2007 whale sampling surveys under the JARPN II coastal components off Kushiro. Paper SC/J09/JR13 presented to the Expert Workshop to Review the Ongoing JARPN II Programme, January 2009. 25 pp. [Paper available from the Office of the IWC].
- Kitakado, T. and Maeda, H. 2016. Fitting to catch-at-age data for North Pacific common minke whales in the Pacific side of Japan. Paper SC/F16/JR43 presented to the JARPNII special permit expert panel review workshop, February 2016 (unpublished). 15 pp. [Paper available from the Office of the IWC].
- Konishi, K., Tamura, T., Isoda, T., Okamoto, R., Hakamada, T., Kiwada, H. and Matsuoka, K. 2009. Feeding strategies and prey consumption of three baleen whale species within the Kuroshio-Current Extension. J. North. Atl. Fish. Sci. 42: 27–40. doi: 10.2960/J.v42.m648.
- Kosaka, S. 2000. Life history of the Pacific saury *Cololabis saira* in the northwest Pacific and considerations on resource fluctuations based on it. *Bull. Tohoku Nat. Fish. Res. Inst.* 63: 1–95 (in Japanese with English abstract).
- Kuroda, H. and Yokouchi, K. 2017. Interdecadal decrease in potential fishing areas for Pacific saury off the southeastern coast of Hokkaido, Japan. *Fish. Oceanogr.* 26(4): 439–454. doi: 10.1111/fog.12207.
- Kuroda, H., Saito, T., Kaga, T., Takasuka, A., Kamimura, Y., Furuichi, S. and Nakanowatari, T. 2020. Unconventional sea surface temperature regime around Japan in the 2000s–2010s: Potential influences on major fisheries resources. *Front. Mar. Sci.* 7. doi: 10.3389/fmars.2020.574904.
- Lindstrøm, U., Fujise, Y., Haug, T. and Tamura, T. 1998. Feeding habits of western North Pacific minke whales, *Balaenop-tera acutorostrata*, as observed in July–September 1996. *Rep. int. Whal. Commn.* 48: 463–469.
- Macleod, K., Fairbairns, R., Gill, A., Fairbairns, B., Gordon, J., Blair-Myers, C. and Parsons, E. C. M. 2004. Seasonal distribution of minke whales *Balaenoptera acutorostrata* in relation to physiography and prey off the Isle of Mull, Scotland. *Mar. Ecol. Prog. Ser.* 277: 263–274. doi: 10.3354/meps277263.
- Maeda, H., Fujise, Y., Kishiro, T. and Kato, H. 2017. Utility of the transition phase in earplugs of the North Pacific common minke whale as an indicator of age at sexual maturity. *Open J. Anim. Sci.* 7: 414–424. doi: 10.4236/ojas.2017.74032.
- Matsuoka, K., Hakamada, T., Fujise, Y. and Miyashita, T. 2000. Distribution pattern of minke whales based on sighting data

during the JARPN 1994–1999. Paper SC/F2K/J16 presented to the workshop to review the Japanese whale research programme under special permit for North Pacific minke whales (JARPN), February 2000. (unpublished). 17 pp. [Paper available from the Office of the IWC].

- Murase, H., Tamura, T., Kiwada, H., Fujise, Y., Watanabe, H., Ohizumi, H., Yonezaki, S., Okamura, H. and Kawahara, S. 2007. Prey selection of common minke (*Balaenoptera acutorostrata*) and Bryde's (*Balaenoptera edeni*) whales in the western North Pacific in 2000 and 2001. *Fish. Oceanogr.* 16: 186–201. doi: 10.1111/j.1365-2419.2006.00426.x.
- Naud, M. J., Long, B., Brêthes, J. C. and Sears, R. 2003. Influences of underwater bottom topography and geomorphology on minke whale (*Balaenoptera acutorostrata*) distribution in the Mingan Islands (Canada). J. Mar. Biol. Ass. U.K. 83(4): 889–896. doi: 10.1017/S0025315403008002h.
- Ohsumi, S. 1977. Minke whales in the coastal waters of Japan. Rep. int. Whal. Commn. 27: 164-166.
- Ohsumi, S. 1983. Minke whales in the coastal waters of Japan in 1981, with special reference to their stock boundary. *Rep. int. Whal. Commn.* 33: 365–371.
- Omura, H. and Sakiura, H. 1956. Studies on the little piked whale from the coast of Japan. Sci. Rep. Whal. Inst. 11: 1-37.
- Pastene, L. A., Goto, M., Kanda, N., Zerbini, A. N., Kerem, D., Watanabe, K., Bessho, Y., Hasegawa, M., Nielsen, R., Larsen, F. and Palsbøll, P. J. 2007. Radiation and speciation of pelagic organisms during periods of global warming: The case of the common minke whale, *Balaenoptera acutorostrata*. *Mol. Ecol.* 16(7): 1481–1495. doi: 10.1111/j.1365-294X.2007.03244.x.
- Pastene, L. A., Goto, M., Taguchi, M. and Kitakado, T. 2016. Temporal and spatial distribution of the 'J' and 'O' stocks of common minke whale in waters around Japan based on microsatellite DNA. Paper SC/F16/JR38 presented to the JARPNII special permit expert panel review workshop, February 2016 (unpublished). 14 pp. [Paper available from the Office of the IWC].
- Roberts, J. J., Best, B. D., Dunn, D. C., Treml, E. A. and Halpin, P. N. 2010. Marine Geospatial Ecology Tools: An integrated framework for ecological geoprocessing with ArcGIS, Python, R, MATLAB, and C++. *Environ. Modell. Softw.* 25(10): 1197–1207. doi: 10.1016/j.envsoft.2010.03.029.
- Skern-Mauritzen, M., Johannesen, E., Bjørge, A. and Øien, N. 2011. Baleen whale distributions and prey associations in the Barents Sea. Mar. Ecol. Prog. Ser. 426: 289–301. doi: 10.3354/meps09027.
- Tamura, T. and Fujise, Y. 2002. Geographical and seasonal changes of the prey species of minke whale in the Northwestern Pacific. ICES J. Mar. Sci. 59(3): 516–528. doi: 10.1006/jmsc.2002.1199.
- Tamura, T., Fujise, Y. and Shimazaki, K. 1998. Diet of minke whales *Balaenoptera acutorostrata* in the northwestern part of the north Pacific in summer, 1994 and 1995. *Fish. Sci.* 64(1): 71–76. doi: 10.2331/fishsci.64.71.
- Tamura, T., Konishi, K., Goto, M., Bando, T., Kishiro, T., Yoshida, H., Okamoto, R. and Kato, H. 2009. Prey consumption and feeding habits of common minke whales in coastal areas off Sanriku and Kushiro. Paper SC/J09/JR9 presented to the IWC Scientific Committee Expert Workshop to review the JARPN II Programme, Yokohama, January 2009 (unpublished). 18 pp. [Paper available from the Office of the IWC].
- Tetley, M. J., Mitchelson-Jacob, E. G. and Robinson, K. P. 2008. The summer distribution of coastal minke whales (*Balaenoptera acutorostrata*) in the southern outer Moray Firth, NE Scotland, in relation to co-occurring mesoscale oceanographic features. *Remote Sens. Environ.* 112(8): 3449–3454. doi: 10.1016/j.rse.2007.10.015.
- Tseng, C. T., Sun, C. L., Yeh, S. Z., Chen, S. C., Su, W. C. and Liu, D. C. 2011. Influence of climate-driven sea surface temperature increase on potential habitats of the Pacific saury (*Cololabis saira*). *ICES J. Mar. Sci.* 68(6): 1105–1113. doi: 10.1093/icesjms/fsr070.
- Víkingsson, G. A., Pike, D. G., Schleimer, A., Valdimarsson, H., Gunnlaugsson, T., Silva, T., Elvarsson, B. Þ., Mikkelsen, B., Öien, N., Desportes, G., Bogason, V. and Hammond, P. 2015. Distribution, abundance and feeding ecology of baleen whales in Icelandic waters: Have recent environmental changes had an effect? *Front. Ecol. Evol.* 3: 6. doi: 10.3389/ fevo.2015.00006.
- Wada, S. 1989. Latitudinal segregation of the Okhotsk Sea-West Pacific stock of minke whales. *Rep. int. Whal. Commn.* 39: 229–233.
- Wada, S. and Numachi, K. 1991. Allozyme analyses of genetic differentiation among the populations and species of Balaenoptera. Rep. int. Whal. Commn. (Special issue) 13: 125–154.
- Waggitt, J. J., Evans, P. G. H., Andrade, J., Banks, A. N., Boisseau, O., Bolton, M., Bradbury, G., Brereton, T., Camphuysen, C. J., Durinck, J., Felce, T., Fijn, R. C., Garcia-Baron, I., Garthe, S., Geelhoed, S. C. V., Gilles, A., Goodall, M., Haelters, J., Hamilton, S., Hartny-Mills, L., Hodgins, N., James, K., Jessopp, M., Kavanagh, A. S., Leopold, M., Lohrengel, K., Louzao, M., Markones, N., Martinez-Cedeira, J., O'Cadhla, O., Perry, S. L., Pierce, G. J., Ridoux, V., Robinson, K. P., Santos, M. B., Saavedra, C., Skov, H., Stienen, E. W. M., Sveegaard, S., Thompson, P., Vanermen, N., Wall, D., Webb, A., Wilson, J., Wanless, S. and Hiddink, J. G. 2020. Distribution maps of cetacean and seabird populations in the North-East Atlantic. *J. Appl. Ecol.* 57(2): 253–269. doi: 10.1111/1365-2664.13525.
- Watanabe, Y. and Lo, N. C. H. 1989. Larval production and mortality of Pacific saury, *Cololabis saira*, in the Northwestern Pacific Ocean. *Fish. Bull. U. S.* 87(3): 601–613.
- Watanabe, K., Tanaka, E., Yamada, S. and Kitakado, T. 2006. Spatial and temporal migration modeling for stock of Pacific saury *Cololabis saira* (Brevoort), incorporating effect of sea surface temperature. *Fish. Sci.* 72: 1153–1165. doi: 10.1111/j.1444-2906.2006.01272.x.
- Watari, S., Murase, H., Yonezaki, S., Okazaki, M., Kiyofuji, H., Tamura, T., Hakamada, T., Kanaji, Y. and Kitakado, T. 2019. Ecosystem modeling in the western North Pacific using Ecopath, with a focus on small pelagic fishes. *Mar. Ecol. Prog.*

Ser. 617-618: 295-305. doi: 10.3354/meps12508.

- Wessel, P. and Smith, W. H. F. 1996. A global, self-consistent, hierarchical, high-resolution shoreline database. J. Geophys. Res: Solid Earth 101(B4): 8741–8743. doi: 10.1029/96JB00104.
- Yasuda, I. and Kitagawa, D. 1996. Locations of early fishing grounds of saury in the north-western Pacific. Fish. Oceanogr. 5(1): 63–69. doi: 10.1111/j.1365-2419.1996.tb00018.x.
- Yasuda, I. and Watanabe, Y. 1994. On the relationship between the Oyashio front and saury fishing grounds in the north-western Pacific: A forecasting method for fishing ground locations. *Fish. Oceanogr.* 3(3): 172–181. doi: 10.1111/ j.1365-2419.1994.tb00094.x.
- Yatsu, A. 2019. Review of population dynamics and management of small pelagic fishes around the Japanese Archipelago. *Fish. Sci.* 85: 611–639. doi: 10.1007/s12562-019-01305-3.
- Zenitani, R., Kato, H. and Fujise, Y. 2000. Some analyses on biological parameters of western North Pacific minke whales, from a view point of stock identification. Paper SC/F2K/J13 presented to the workshop to review the Japanese whale research programme under special permit for North Pacific minke whales (JARPN), February 2000. (unpublished). 17 pp. [Paper available from the Office of the IWC].
- Zerbini, A. N., Friday, N. A., Palacios, D. M., Waite, J. M., Ressler, P. H., Rone, B. K., Moore, S. E. and Clapham, P. J. 2016. Baleen whale abundance and distribution in relation to environmental variables and prey density in the Eastern Bering Sea. *Deep Sea Res. II: Top. Stud. Oceanogr.* 134: 312–330. doi: 10.1016/j.dsr2.2015.11.002.

Received: March 1, 2021 Accepted: July 26, 2022 Published online: October 25, 2022